HIKES IN THE PUENTE CHINO HILLS WILDLIFE CORRIDOR

(UPDATED SEPT 30, 2023)

Join us on these hikes and become familiar with everything our hills have to offer. The Puente-Chino Hills Task force (PCHTF), a group within the Sierra Club, organizes the hikes. The PCHTF is working towards the preservation of the Wildlife Corridor as an island of beauty and biological significance in a sea of urbanization. The hikes should appeal to people who want to stay in shape, are eager to enjoy the outdoors, and want to know more about their hills and wildlife.

HIM	KE SUMMARY 2023-2024	DATE
1	Powder Canyon (Rowland Heights)	Oct 21
2	Lower Aliso Canyon Trail, (CHSP)	Nov 18
3	Gilman Peak (CHSP)	Dec 16
4	La Vida Trail (CHSP)	Jan 20
5	Rim Crest (CHSP)	Feb 24
6	Skyline Trail, Buddhist Temple (Hacienda Heights) 10 am	Mar 23
7	7th Avenue (Hacienda Heights)	Apr 13
8	East Fence Line Trail (CHSP)	May 11

DETAILED HIKE DESCRIPTIONS

Hike 1

Oct 21 Sat

O: Powder Canyon: (Rowland Heights)

Enjoy a 4.5 mi, 680-foot gain hike and info about the Powder Canyon Significant Ecological Area. Meet 9 am at the Powder Canyon entrance (equestrian ring) along Old Fullerton Rd , 400 yards W of Harbor Blvd (near Pathfinder) in La Habra Heights. Parking is limited so you may have to park on Fullerton Road and walk to the ring. Bring water, a snack, and sturdy shoes. Rain within 48 hours cancels. Leaders: Fred Reed and Eric Johnson, 714 325-2710 *Note: Take note to find the right parking lot. This is the Old Fullerton Rd/Harbor Blvd intersection in La Habra Heights, near 2345 Fullerton Rd, La Habra Heights, not the more southern Fullerton Rd/Harbor Blvd intersection.* (GPS: 33°57'51"N, 117°55'18"W) (33.964 N,117.922 W)

Hike 2

Nov 18 Sat

1

O: Lower Aliso Canyon Trail, Chino Hills State Park

Enjoy a hike along a ridge and through this gentle sloping valley. This is a 7 mile, 800 ft gain hike. Meet 9 am at the park headquarters at the Rolling M Ranch Barn. Ridesharing encouraged, \$10 fee for parking. Bring water, snack, and

sturdy shoes. Rain within 48 hours cancels. Leaders: Eric Johnson, Fred Reed, 714 325-2710

(GPS: 33°55'25"N, 117°42'22"W) (33.923, 117.706)

Note: The park is located 10 miles northwest of Corona. Take the 91-Freeway to Highway 71-North, turn left at Soquel Canyon. Proceed to Elinvar and turn left. Elinvar merges into Sapphire to the left, the park entrance is located on the right at 4721 Sapphire Road. Drive into the park from the entrance up the 3 mile road to the Barn, which takes 15 minutes.

Hike 3

Dec 16 Sat

O: Gilman Peak (Yorba Linda), Chino Hills State Park

We'll ascend to Gilman peak with a stunning 360° view. This is a 6 mile, 1,200' gain hike including some very steep sections. Meet 9 am at Rim Crest Dr. in Yorba Linda (park on NE side, note parking warnings). Bring water, a snack, and sturdy shoes. Rain within 48 hours cancels.

Leaders: Fred Reed, 714 325-2710, Eric Johnson

(GPS: 33°54'31"N, 117°46'49"W) (33.909 N, 117.780 W)

Hike 4

Jan 20 Sat

O: La Vida Trail (Brea), Chino Hills State Park

Hike a remote and relatively unknown loop through the back hills of Brea in the Chino Hills State Park. A 4.5 mile loop, 1000 foot gain, along a trail crossing Sonome Creek. Meet 9 am in Olinda Village at 200 Verbena Ln (and Olinda <u>Dr</u>, not <u>Place</u>); off Carbon Canyon Rd) Bring water, a snack, and sturdy shoes. Rain within 48 hours cancels.

Leaders: Eric Johnson and Fred Reed, 714 325-2710 (GPS: 33°55'49"N, 117°48'13"W) (33.930 N, 117.804 W)

Hike 5

Feb 24 Sat

O: Rimcrest (Yorba Linda), Chino Hills State Park

Join us on a hike as we travel along a ridgeline and shaded valley in Chino Hills State Park. This is a 7 mile 950' gain hike. Meet 9 am at Rim Crest Dr. in Yorba Linda (park on NE side, note parking warnings). Bring water, a snack, and sturdy shoes. Rain within 48 hours cancels.

Leaders: Fred Reed, 714 325-2710, Eric Johnson

(GPS: 33°54'31"N, 117°46'49"W) (33.909 N, 117.780 W)

Hike 6

Mar 23 Sat

O: Skyline trail/Buddhist Temple, (Hacienda Heights)

A leisurely hike with a couple of steep sections along the ridge between La Habra Heights and Hacienda Heights, with lunch at the turnaround point of the Buddhist Temple on Hacienda Blvd. A 1,000 foot gain over 4 miles through walkways under Colima and Hacienda Blvds. **Meet 10:00 AM.** Park on S. Holmes Circle

between S. Hermitage Dr and E. Cargreen Ave. Vegetarian lunch (\$10) with time to look around the largest Buddhist temple in the Western Hemisphere. Bring water, and sturdy shoes. **No tank tops/sleeveless or shorts allowed onto the temple grounds.** Leaders: Fred Reed, Eric Johnson 714 325-2710 (GPS: 33°58'45"N, 117°59'17"W) (33.979 N, 117.988 W)

Hike 7

Apr 13 Sat

O: 7th Avenue (Hacienda Heights)

Hike with us in the hills of Hacienda Heights with great views of the San Gabriel Mtns. 5 mi, 1,100' gain. The preservation of this land launched the Habitat Authority effort. Meet 9 am at 7th Ave and E. Orange Grove Ave, Hacienda Heights. Bring water, snacks, and sturdy shoes. Rain within 48 hours cancels. Co-leaders: Fred Reed and Eric Johnson, c 714 325-2710 14600 Orange Grove Ave, Hacienda Heights, CA (GPS: 34°00'34.89 N, 117°59'38.45"W) (34.011 N, 117.997 W)

Hike 8

May 11 Sat

O: East Fence Line Trail (Chino Hills), Chino Hills State Park

We'll start at the CHSP headquarters at the Rolling M Ranch barn, and for 6 miles and 1,000 feet vertical; hike the hills and valleys to the east with some great views both of the park and east into Corona. Meet 9 am. Ridesharing encouraged, \$10 fee for parking. Bring water, snacks, and sturdy shoes. Rain within 48 hours cancels.

Leaders: Fred Reed, 714 325-2710, Eric Johnson (GPS: 33°55'25"N, 117°42'22"W) (33.923, 117.706)

Note: The park is located 10 miles northwest of Corona. Take the 91-Freeway to Highway 71-North, turn left at Soquel Canyon. Proceed to Elinvar and turn left. Elinvar merges into Sapphire to the left, the park entrance is located on the right at 4721 Sapphire Road. Drive into the park from the entrance up the 3 mile road to the Barn, which takes 15 minutes.

GENERAL INFORMATION

- The "O" in front of each hike is a Sierra Club designation that means that it is a trail hike not requiring use of map and compass. These are all front country hikes.
- The GPS coordinates are listed for each trailhead.
- For all hikes, please bring good walking shoes (lug soles recommended), water, a snack, and sunscreen and/or a hat.
- CHSP = Chino Hills State Park

For more information regarding these hikes, please contact the leaders: Fred Reed: 714 325-2710, fkreed@msn.com Eric Johnson: home 714 524-7763 For more information about the wildlife corridor that extends from Whittier to the Anaheim Hills, go to:

http://Savethewildlifecorridor.org Hillsforeveryone.org Habitatauthority.org Savethemissingmiddle.org Chinohillsstatepark.org

Print these out and attach them to your refrigerator to ensure a good dose of exercise this year.

In the unlikely event that you would like to be removed from this email distribution list, just send the request in an email to <u>fkreed@msn.com</u>

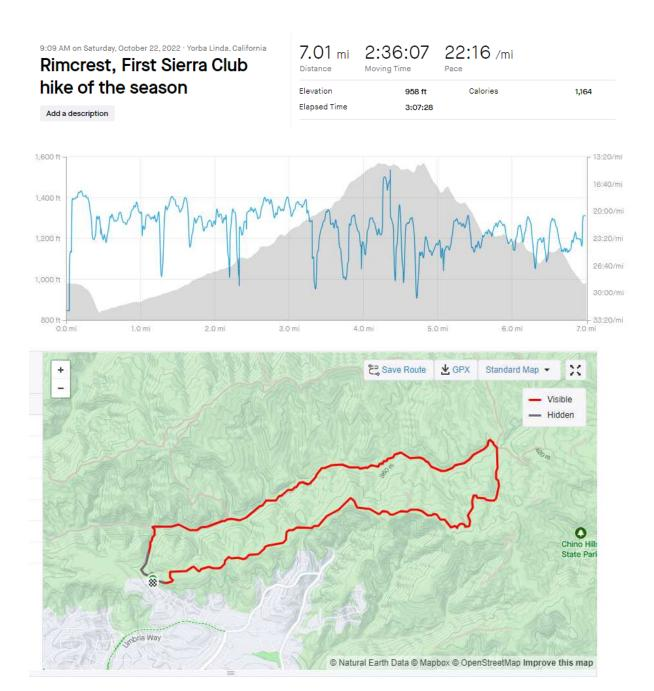
There is a pleasure in the pathless woods,

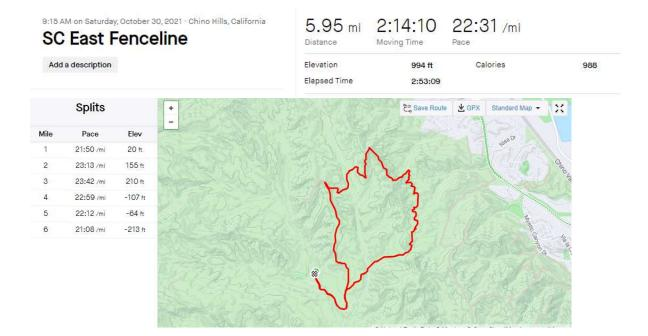
There is a rapture on the lonely shore,

There is society, where none intrudes,

By the deep sea, and music in its roar:

love not man the less, but Nature more. Lord Byron





9:09 AM on Saturday, December 10, 2022 · Chino Hills, California Upper Aliso, Faultline hike

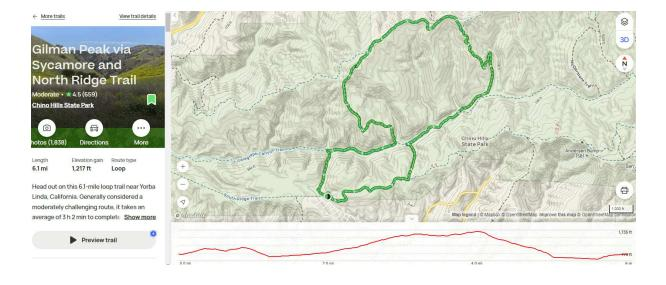
	Elevation	943 ft	Calories	870
1	5.24 mi	2:06:43	24:10 /mi	

2:54:14

Add a description

	Splits		+ -		Elle				C Save Route	⊻ GPX	Standard
ile	Pace	Elev									
ţ.	22:49 /mi	106 ft	PA is					N	N SOR		
	24:10 /mi	53 ft	Stor a					Sol.	1-2412		
i i	26:50 /mi	219 ft	an la					2	1200		
	22:15 /mi	-3 ft	20-3			PN =	-	2	1.5-1A		
	25:10 /mi	-301 ft	2500			\cap	1999		3 20		-11-1
24	22:25 /mi	-74 ft				<u>ــــــــــــــــــــــــــــــــــــ</u>		245	1		
			and the second s		Sm			© Natura	Earth Data @ Ma	aphox © Ope	enStreetMa
ο π					(Bm)			© Natura	H Earth Data © Ma	apbox © Ope	-
0 ft	nJur	Im	n.	MM	W W		And	© Natura		apbox © Ope	enStreetMa
2	white	l	A.	M	why .		M	© Natura		apbox © Ope	16:40/mi

Elapsed Time



9:11 AM on Saturday, January 22, 2022 · Brea, California

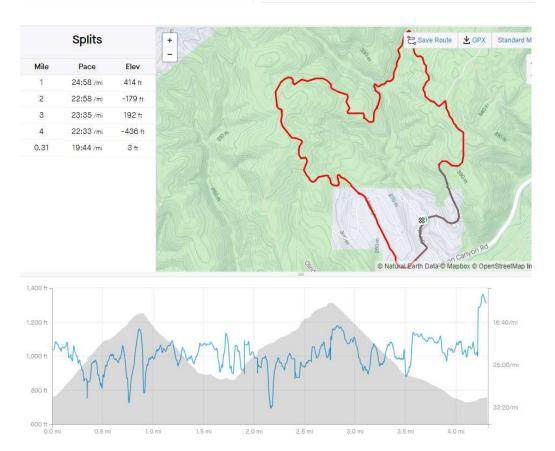
La Vita SC hike

 4.31 mi
 1:40:21 Moving Time
 23:14 /mi

 Distance
 978 ft
 Calories
 717

 Elevation
 978 ft
 2:02:55
 717



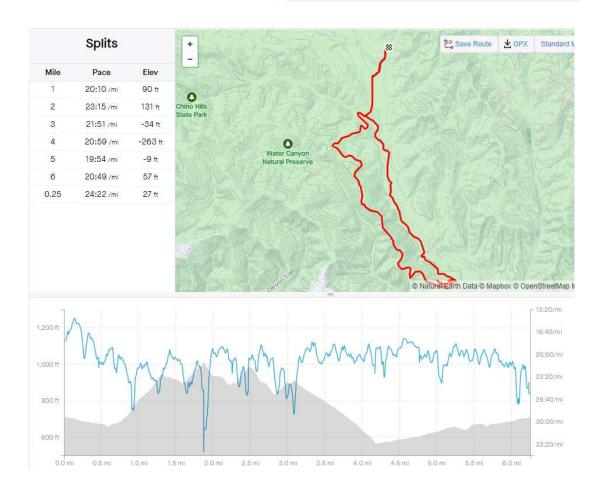


9:08 AM on Saturday, December 11, 2021 · Chino Hills, California

Lower Aliso SC hike

Add a description

6.25 mi	2:13:11 Moving Time	21:17 /mi	
Elevation	747 ft	Calories	1,038
Elapsed Time	2:36:15		



9:10 AM on Saturday, April 8, 2023 - Hacienda Heights, California

7th ave, Sierra Club hike

4.71 mi 1:57:57 25:00 /mi Distance Moving Time Pace

Add a description Elevation 1,097 ft Calories 783 Elapsed Time 2:36:29 Steps 11,304 Shoes: -Strava iPhone App Splits 🔁 Save Route 👱 GPX Standard Map 📼 💥 + abarum Trail -Mile Visible Pace Elev — Hidden 23:58 /mi 1 532 ft 2 22:31 /mi 27 ft 3 28:39 /mi -436 ft 4 26:33 /mi 266 ft 0.71 22:41 /mi -404 ft 320 Ter ocado © Natural Earth Data © Mapbox © OpenStreetMap Improve this map 1,200 ft 16:40/mi 25:00/mi 1.000 ft 33:20/mi 800 ft 41:40/m) 600 ft 50:00/mi 0.0 mi 2.5 mi 4.5 mi

9:17 AM on Saturda	y, May 13, 2023 ·	· La Habra	Heights,	California
--------------------	-------------------	------------	----------	------------

Powder Canyon SC hike

4.36 mi 1:37:59 22:28 /mi Pace

Moving Time Distance

Elev

Add a description

;

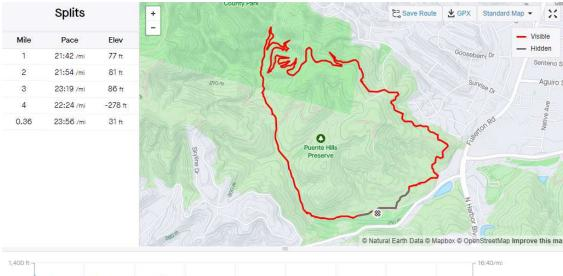
Elevation	680 ft	Calories
Elapsed Time	2:03:53	Steps

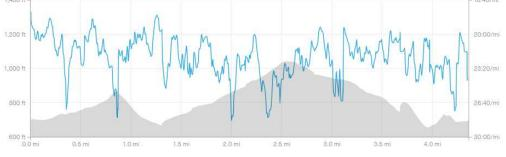
Strava iPhone App

Shoes: -

724

9,816








Fred R

April 13, 2019 at 10:18 AM - Hacienda Heights, California



2.0 mi

1.5 mi

2.5 mi

3.5 mi

PCHTF hikes for 2023/2024

1,000 ft 800 ft 600 ft 0.0 mi

0.5 mi

1.0 mi